

1st evAAL Competition (2011): Report from preparity work

evAAL Workshop at AAL Forum 2011

Juan Pablo Lázaro TSB, Valencia

jplazaro@tsbtecnologias.es http://www.tsbtecnologias.es

AAL Forum 2011

Lecce (Italy), 26/9/2011

AGENDA

- Context of evAAL
- First Competition in 2011
 - Objective and call
 - Organizational aspects: committees and chairs
 - Living Lab requirements
 - The Reference Localization system
 - Tools:
 - Integration package
 - Evaluation software

2



CONTEXT of evAAL



- EvAAL (Evaluating AAL Systems Through Competitive Benchmarking) is an international contest
- Enable the comparison of different AAL solutions, by establishing suitable benchmarks and evaluation metrics that will be progressively refined and improved in the years. In particular, EvAAL will focus not only on comparison of algorithms, but also of cost, deployment effort, time and costs, etc.
- Open to all issues related to:
 - the test environment (living laboratories vs. into the wild),
 - the benchmarking (automatic vs. based on users' evaluations),
 - to the tools supporting the competition etc.
- Different tacks: this year localization, next year loc. + reasoning?

CONTEXT of evAAL evAAL, AALOA and universAAL

□ evAAL is a project in AALOA (evaal.aaloa.org)

□ AALOA (<u>www.aaloa.org</u>): aaloa.org/manifesto

...our mission, which is to:

ERSA

- Bring together the resources, tools and people involved in AAL in a single forum that makes it much easier to reach conclusions on provisions needed to achieve AAL progress;
- Make sure that all technology providers, service providers and research institutions involved in AAL are either directly involved in AALOA or (as a minimum) aware of decisions it promotes;
- Involve end-user representatives in all work of AALOA;
- Identify key research topics in AAL, and reach agreement on prioritization of these;
- Design, develop, evaluate, standardize and maintain a common service platform for AAL.
- AALOA is currently funded by universAAL and individual contributions
- evAAL is currently funded by universAAL and individual contributions: CNR-ISTI, UPM-LST, ITACA, TSB S.A., FhG, AIT, RSD, SINTEF
- □ The future: stand-alone and sustainable competition with a wide community supporting its purpose.
- universAAL is a EU-FP7 IP Research project: http://www.universaal.org



2011 COMPETITION: Objectives and call for competitors

□ From http://evaal.aaloa.org/current-competition/cfc:

- <u>The scope of this competition is to award the best indoor</u> <u>localization system from the point of view of Ambient Assisted</u> <u>Living (AAL) applications.</u>
- This competition is an opportunity to <u>bring together both</u> <u>academic and industrial research communities</u> to:
 - work together on challenging and open problems,
 - evaluate various approaches, and

ERSA /

- to envision new research opportunities.
- This competition is the <u>first of several</u> planned by universAAL to find good solutions to different challenges in the AAL domain.

2011 COMPETITION: Organizational aspects

EvAAL 2011 - Technical Program Committee General Co-Chairs:

- Dr. <u>Stefano Chessa</u>, Department of Computer Science, University of Pisa and ISTI-CNR, Italy
- Dr. Sergio Guillem, ITACA-UPV University of Valencia, Spain

Local Committee:

Juan Pablo Lázaro (TSB Soluciones Tecnologicas, Spain)

Dario Salvi (LST group at Polytecnic University of Madrid, Spain)

Pilar Sala and Alvaro Fides (ITACA-UPV, Spain)

Publication chair: Dr. Reiner Wichert (Fraunhofer IGD, Germany)

Publicity Chairs: Casper Dahl Marcussen (Region Syddanmark ,Denmark); Dr. Francesco Potortì (ISTI-CNR, Italy) **Technical Program Committee Co-Chairs:** Dr. Rainer Mautz (ETH Zurich) - responsible for the reviewing process Dr. Francesco Furfari (ISTI-CNR, Italy) - responsible for on site evaluation committee Dario Salvi (Polytecnic University of Madrid, Spain) responsible for benchmarking Juan Pablo Lázaro (TSB Spain) - responsible for relationship and requirements with the hosting living lab **Technical Program Committee:** Bruno Andò (University of Catania, Italy); Paolo Barsocchi (ISTI-CNR, Italy); Philippe Canalda (University of Franche-Comté, France); Francesco Furfari (ISTI-CNR, Italy); Ivan Martinovic (University of Kaiserslautern, Germany) Rainer Mautz (ETH Zurich) Filipe M. L. Meneses (University of Minho, Portugal) Adriano J. C. Moreira (University of Minho, Portugal) Saied Tezari (Fraunhofer IGD, Germany) Reiner Wichert (Fraunhofer IGD, Germany) **Collaborators and evaluators:** Angel Martínez, Miguel Angel Llorente, Jose Blasco, Eduardo Montón, Elena Castellano (TSB, Valencia, ES); Juan Antonio (Universidad de Sevilla) Jose Blasco y Eduardo Montón (TSB, Valencia, ES) Claus Nielsen (Delta, DK); Patricia Gil (secretary)



2011 COMPETITION: Living Lab and Local Committee

- Requirements:
 - A place that simulates a house. Not a laboratory.
 - If possible, with rooms.
 - Possibilility to easily host different technologies and devices:
 - Removable ceiling/floor
 - Ethernet, Wi-Fi, clean RF- environment (no interference)
 - Easy to attach devices.
 - Audio system
 - Continuous video recording system
 - Availability of supporting team
 - Availability of other meeting room
 - Screen to show paths in real time
 - Possibility to hide paths (painted on the floor)

2011 COMPETITION: Living Lab and Local Committee



2011 COMPETITION: Reference Localization System

- We needed a reference localization system to compare with competitor's samples.
- It should be the most precise localization system -> maybe expensive -> look for agreement/involvement in the competition (sponsor).
 - <u>Technology based</u>: Intelligent floor. German company (FutureShape).



ERSAL

- It was precise enough

Could work together with other floor based systems (layers)
We show it working in FZI Living Lab in Karlsruhe

AAL Forum 2011

2011 COMPETITION: Reference Localization System

AAL Forum 2011



- Human based: trained actor to move in the same way. How?
 - Metronom and trained user.

•

- Pre-defined paths (marks on the floor) with theoretical position.
- Studies about antropometric

IVERSA A

Verification tests + tolerance -> accuracy rules:
 0,5m = 10/10 points.





10



Lecce (Italy), 26/9/2011

2011 COMPETITION: Tools : Integration tool

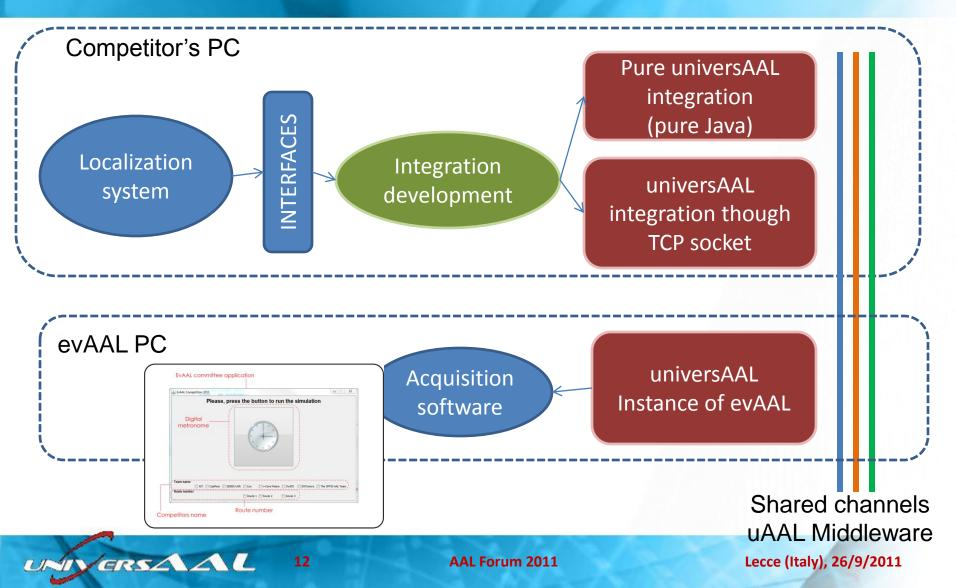
□ Integration of universAAL forced. Why?

11

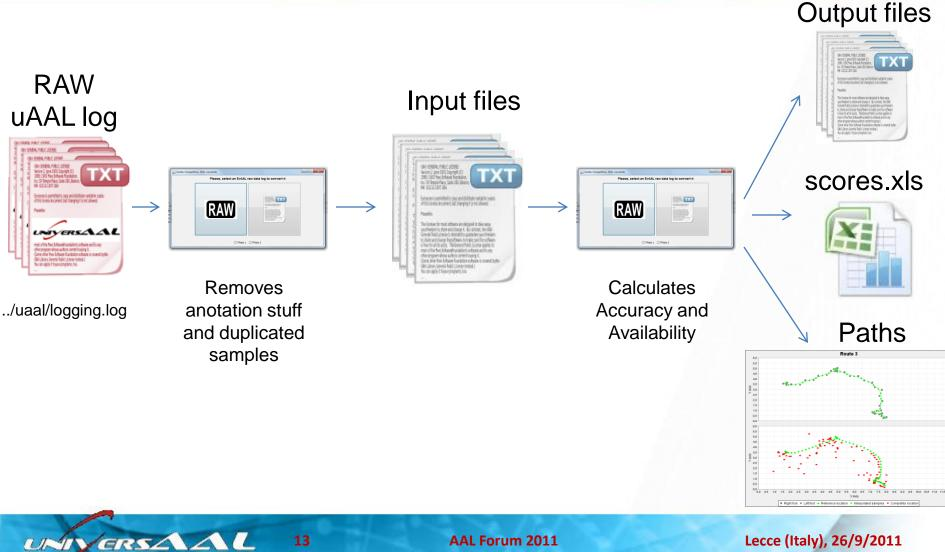
- Competing systems must demonstrate that they are able to integrate with external (not only standalone)
- Offer our execution platform to <u>external developers</u>, together with tools that have been implemented within the project.
- It is <u>the easiest way for us</u> to provide a system that captures the information is real-time thanks to the intrinsic capacity of universAAL platform.



2011 COMPETITION: Tools : Integration tool



2011 COMPETITION: Tools : Evaluation tool (accuracy and availability)



Lecce (Italy), 26/9/2011

AAL Forum 2011

Now it is time to see our competitors





AAL Forum 2011

Lecce (Italy), 26/9/2011

Thank-you!

TSB Soluciones Tecnológicas para la Salud y el Bienestar Ronda Auguste y Louis Lumiere, 23 Nave 13 46980 PATERNA (VALENCIA), SPAIN Tel: +34 961 82 71 77 **JUAN-PABLO LÁZARO & ANGEL MARTINEZ**

jplazaro@tsbtecnologias.es; amartinez@tsbtecnologias.es

15



location, date

Precision Indoor Objects Positioning based on Phase Measurements of Microwave Signals

Igor B. Shirokov

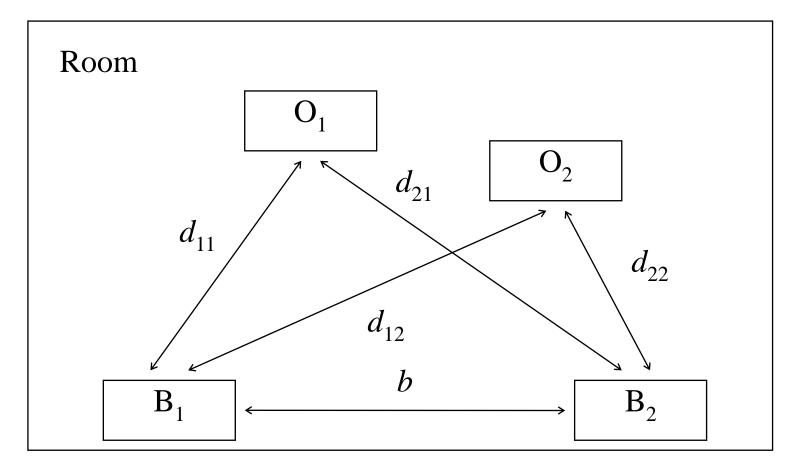


Sevastopol National Technical University

Outline

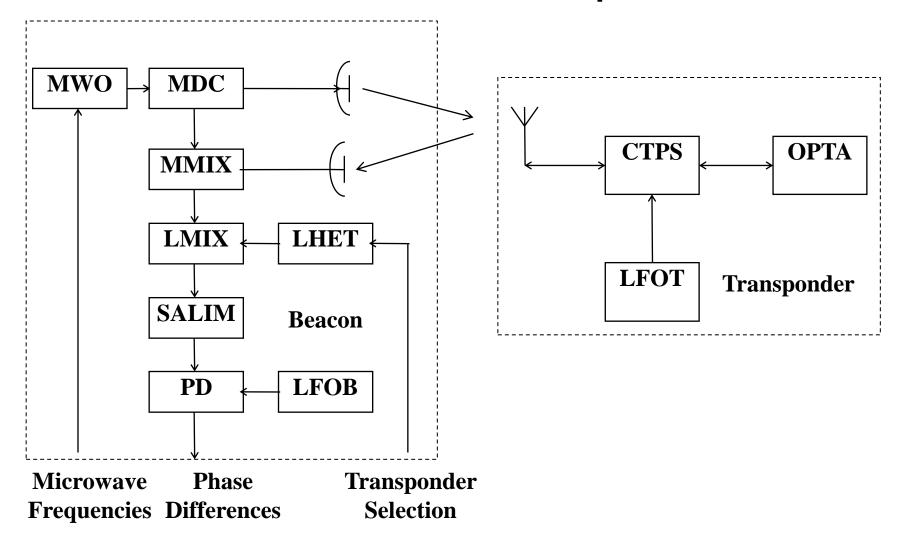
- Introduction
- Approach to a Problem
- Base equation
- The System Implementation
- Conclusion

Approach to a Problem



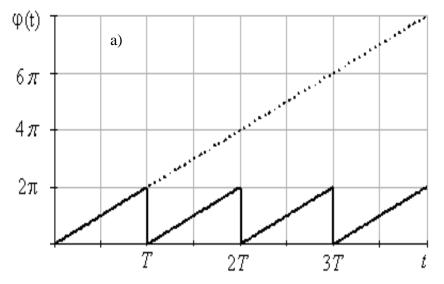
Placing the beacons and the objects in the room

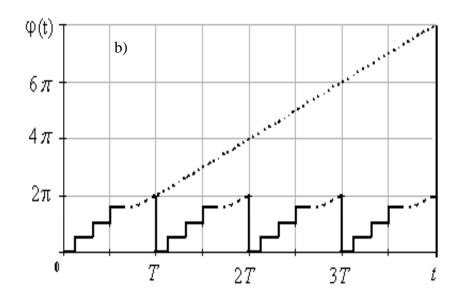
The block diagram of each beacon and each transponder



$$\begin{aligned} & \text{Base equation} \\ u_{i1}(t) = U_{i0} \sin \left[\omega_{i0} t + \varphi_{i0} \right] \\ u_{ij2}(t) = A_{ij} U_{i0} \sin \left[\omega_{i0} t + k_{i0} d_{ij} + \varphi_{i0} \right] \\ u_{ij3}(t) = A'_{ij} U_{i0} \sin \left[\left(\omega_{i0} + \Omega_{j} \right) t + k_{i0} d_{ij} + \varphi_{i0} + \varphi_{jL} \right] \\ u_{ij4}(t) = A^{2}_{ij} U_{i0} \sin \left[\left(\omega_{i0} + \Omega_{j} \right) t + k_{i0} d_{i} + k'_{i0} d_{ij} + \varphi_{i0} + \varphi_{jL} \right] \\ u_{ij5}(t) = A^{2}_{ij} U_{i0} \sin \left[\Omega_{j} t + 2k_{i0} d_{ij} + \varphi_{jL} \right] \\ u_{ij6}(t) = U_{0} \sin \left[\Omega_{ij} t + 2k_{i0} d_{ij} + \varphi_{jL} - \varphi_{iH} \right] \\ \Psi_{ij}: 2k_{i0} d_{ij} + \Delta \Omega t + \varphi \qquad D = \frac{\Delta \varphi \cdot c}{4\pi (f_{1} - f_{2})} \end{aligned}$$

Frequency transformation





The law of microwave signal phase changing

 $\Omega_j = 2\pi/T_j$

$$F_j = \Omega_j / 2\pi = 10 \,\mathrm{kHz}$$

 $f_{i0} = \omega_{i0}/2\pi = 1.5 \,\text{GHz}$

The System Implementation



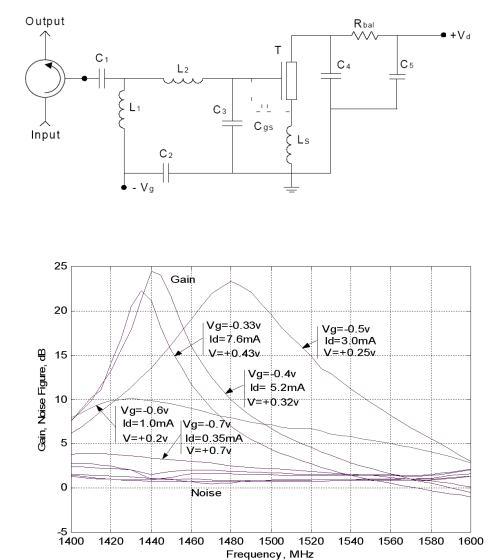






OPTA Design





Conclusion

- The considered equipment possesses the simplest design and the lowest cost
- The metrological features are high
- The calculation routines are quite realized
- The equipment installation does not demand the extended manpower
- The transponder does not generate any radio signals

Thank you for attention

Igor Shirokov shirokov@ieee.org



HOMER A Modular Platform for Event Recognition in Smart Homes

Thomas Fuxreiter

(AIT Austrian Institute of Technology / Biomedical Systems)

Thomas Fuxreiter | Health & Environment - Biomedical Systems



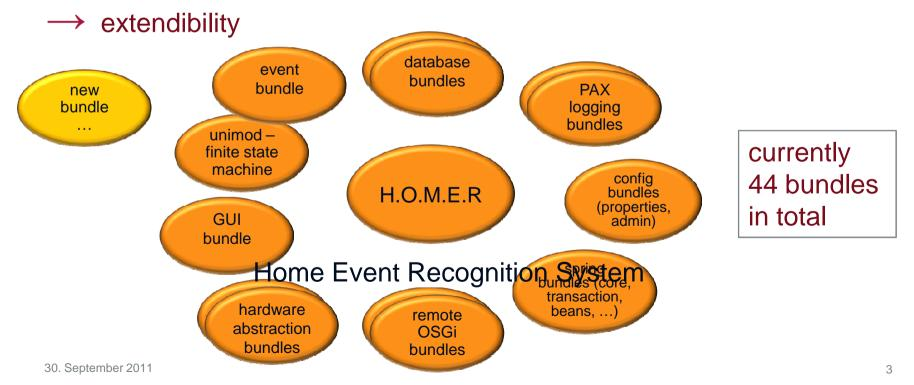
What is HOMER?

- Software platform for Smart Homes
- Integration of various home automation systems (Eaton, Legrand, KNX)
- Core functionality: Event and situation recognition
- In the AAL domain HOMER can help increasing:
 - Safety
 - Autonomy
 - Self-confidence
- Smart Home features:
 - Comfort (e.g. automatic switching of appliances)
 - Energy-efficiency



Modularity and flexibility

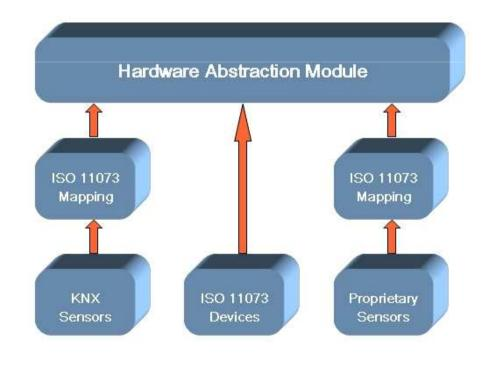
- Apache Felix OSGi framework implements the OSGi R4 service platform specification
- Spring DM make it easy to run Spring applications in an OSGi platform – or run OSGi bundles as a standalone application





Standardized hardware integration

- Standardized format for sensor and device communication
- → ISO/IEEE 11073 10471 Independent Living Activity Hub Specification

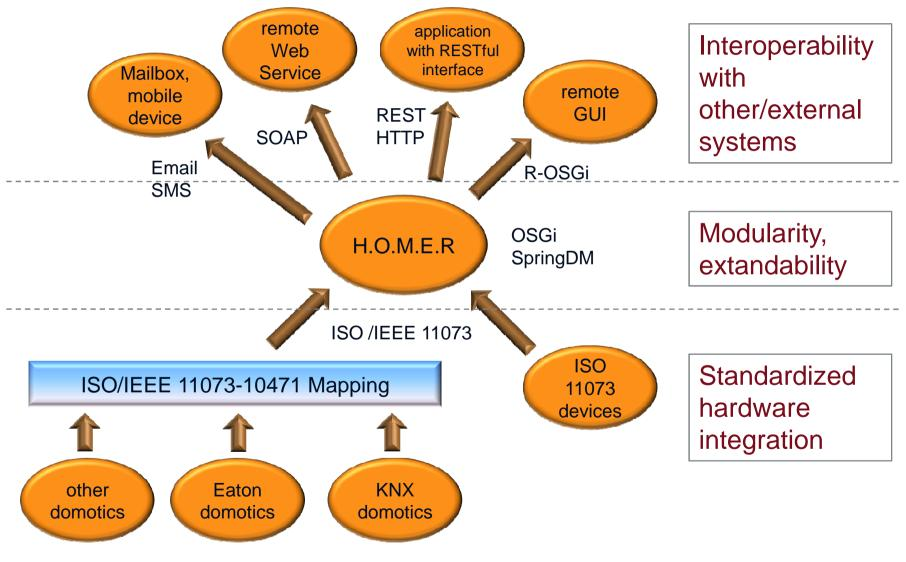


All connected systems are mapped to 11073 standard, e.g. KNX, LON, and other proprietary protocols (Eaton, Legrand,...)

Mappings and hardware layers are itself exchangeable OSGI bundles



Interoperability with other systems



September 30, 2011

Graphical user interface for configuration ...



🛃 HOMER Admin Interface					
File Help					
6: Scenario Simulator				Outline Outline P Sensors - Senor 20 - Senor 21 - Senor 22 - Senor 23 - Senor 24	C C + o ×
3: SystemEvents				Hardware ID: Sensortype:	13 ?sensor.get().assi MDC_AI_TYPE_SENSOR_MOTION
Syst				Sensortype.	
3				Vendor:	Moeller
IIIs				Gateway:	GW2:2394820
2 : SensorEvents				Room ID:	9
2:			••-	Position-x:	4800
				Position-y:	2700
				Position-z:	0
				Configuration:	Aol 5
	1000-			?config.sensor.coordinates:	106 4800.0 3000.0 107 5401.0 3001.0 108 5400.0 2400.0
					109 4799.0 2399.0
	cm 5 : Even	0 1000 2000 3000 4000 5000 6000 7000 8000 9 t Player [4 : Statistics]	3000 10000 11000		

30. September 2011

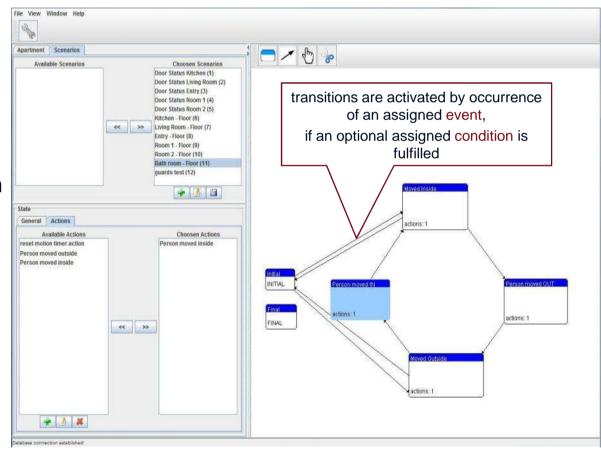


Processing of events with Finite State Machines

- Employs UniMod open source project (<u>http://unimod.sourceforge.net</u>)
- Predefined rulesets for FSMs:
- door, window status
- room change
- device status through energy consumption

Actions:

- starting a timer
- raising an alarm
- setting a variable
- activate an actuator





First scenarios

- Person tracking
- Activity index
- Activity during nighttime
- Energy consumption monitoring
- Status of devices (on/off)
- Get up in the morning
- Came home before night

Possible scenarios for primary user

- Warnings on open doors or running devices
- Daily agenda
- Calendar and reminder

Mainly monitoring scenarios for safety in people's homes



EvAAL competition – person tracking

- Set of 20 Passive Infrared Sensors (PIR) from Eaton
- Battery-powered and wireless data transmission (proprietary)
- USB gateway



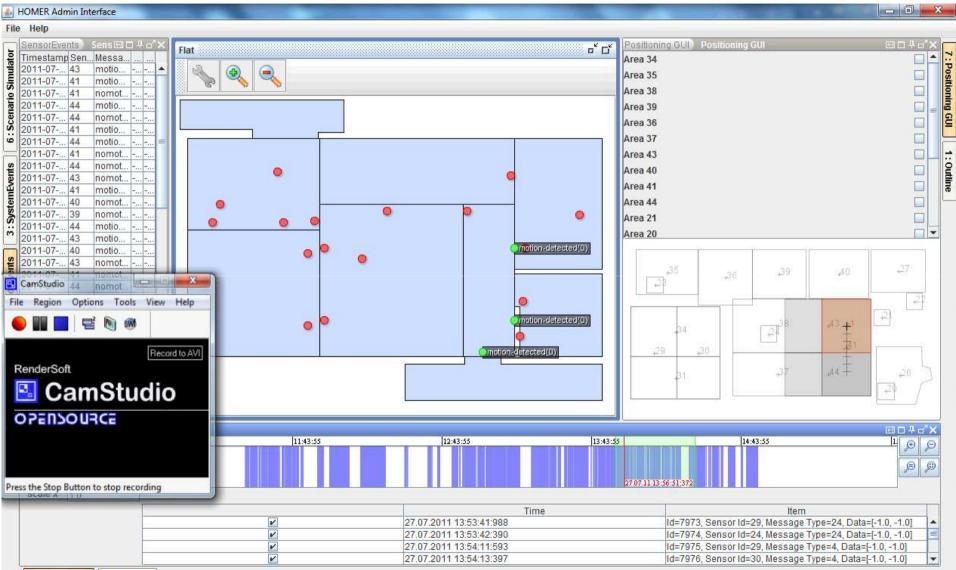


EvAAL competition – person tracking II



EvAAL competition – person tracking III





5: Event Player 4: Statistics

30.09.2011



HOMER Core is Open Source

- HOMER Core is a project incubated in AALOA association
- Download at <u>http://homer.aaloa.org</u>
- Including a template for integration of other sensor networks

Contact: <u>thomas.fuxreiter@ait.ac.at</u>





Sherlock: A Hybrid Positioning System based on Standard Technologies

EvAAL 2011

T. Ruiz-López, J.L. Garrido, C. Rodríguez Domínguez, M. Noguera

Department of Software Engineering University of Granada September 2011



Motivation

- Architecture of the System
- Implementation
- Conclusions

Motivation

Wide variety of technologies

Ultrasounds, Infrarreds, Inertials, Radio Frequency...

Different positioning methods

Triangulation, Proximity, Dead Reckoning, Scene Analysis

Various architectures

Terminal-based, Network-based, Terminal-assisted

Different scopes

Indoor / Outdoor

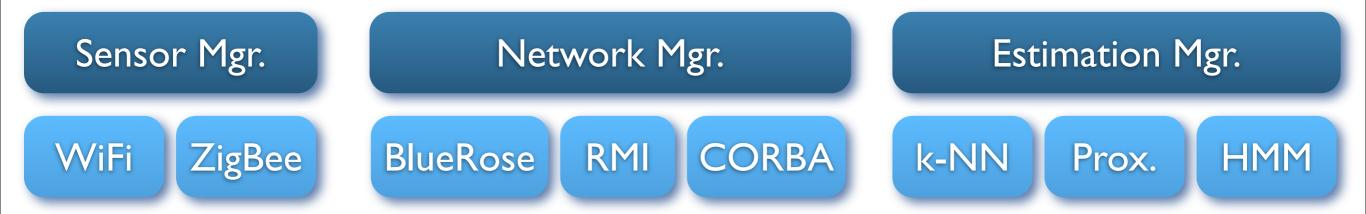
Non-functional Requirements

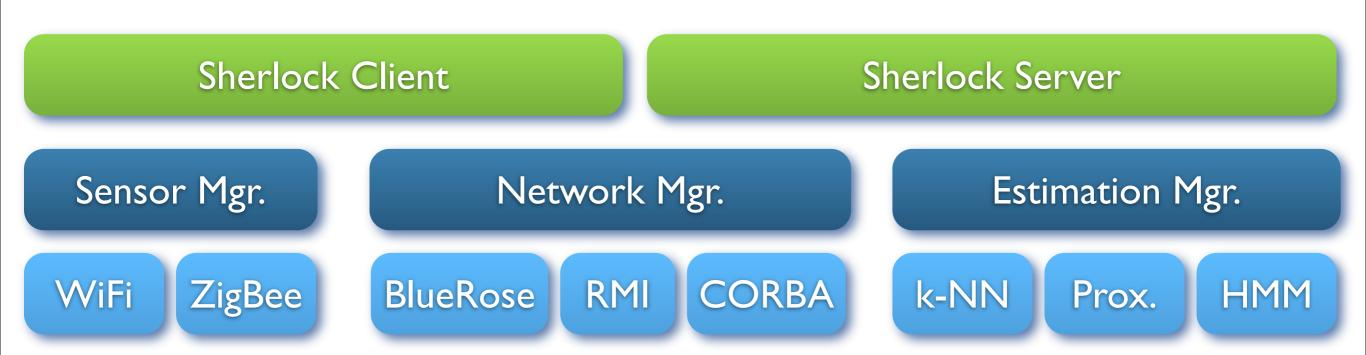
Accuracy, Responsiveness, Privacy, Robustness, Scalability...

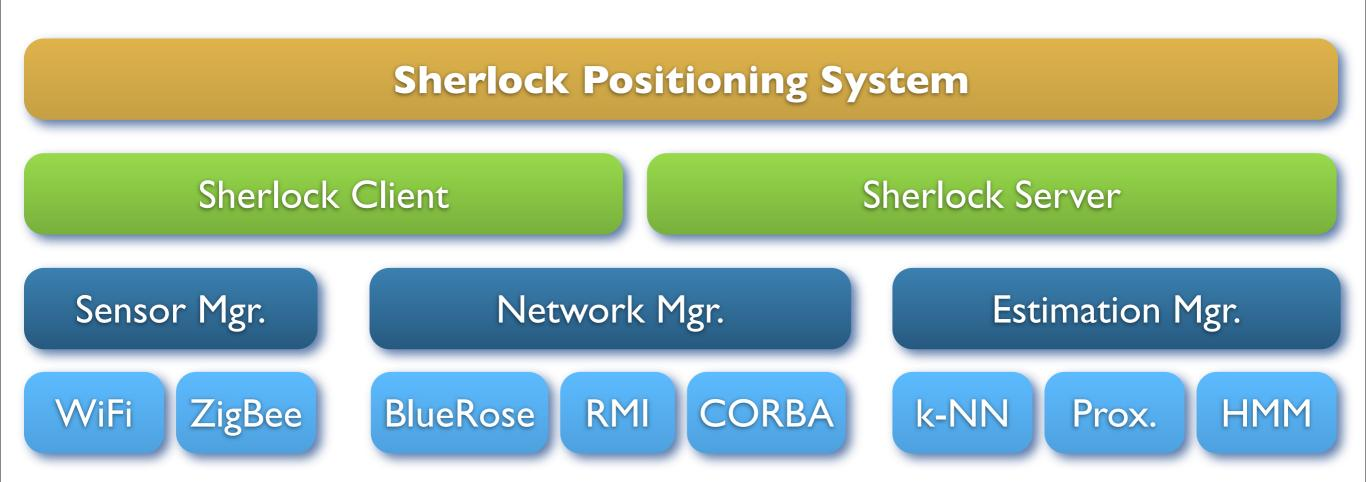


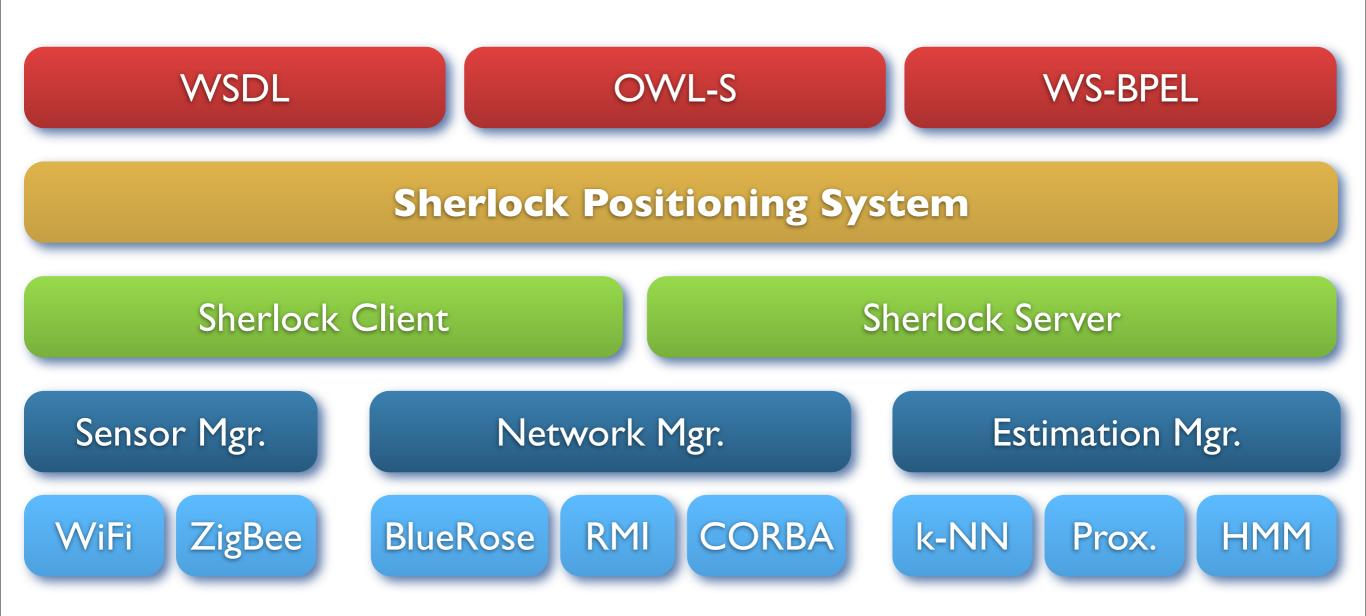


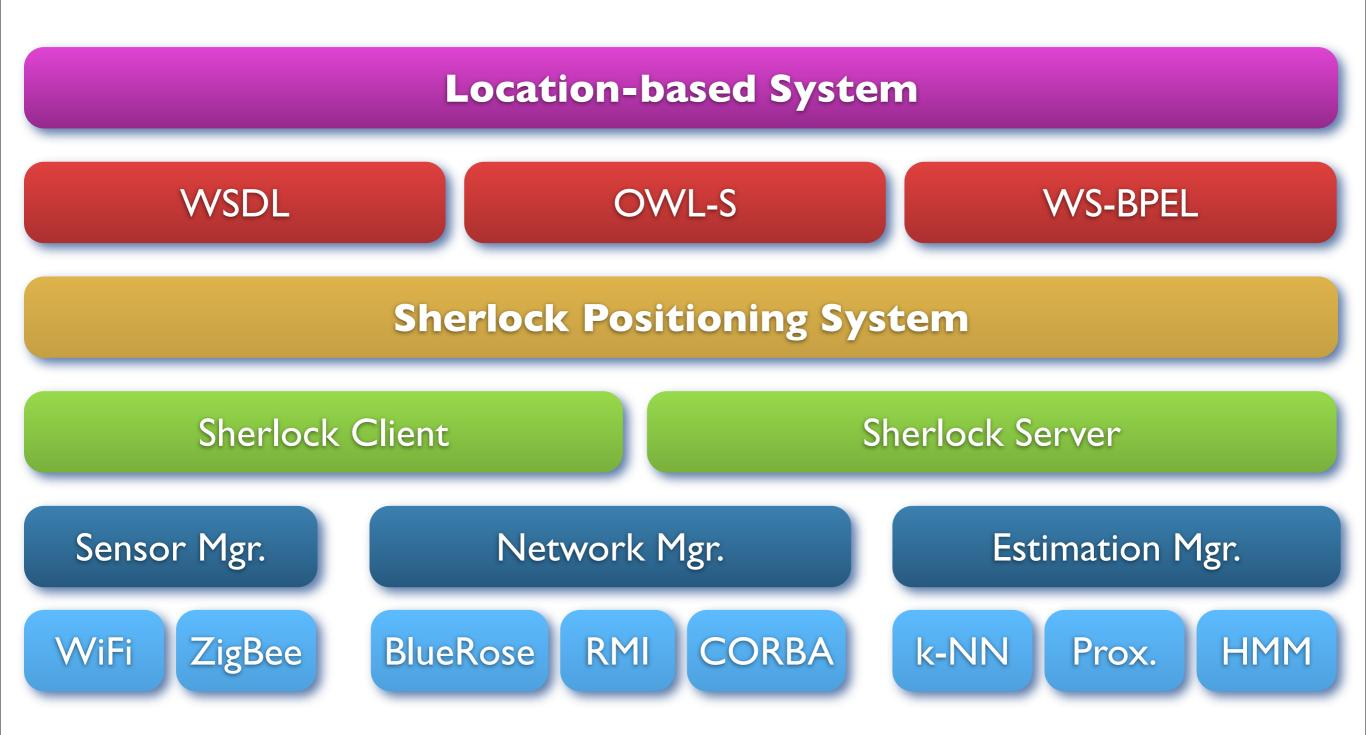


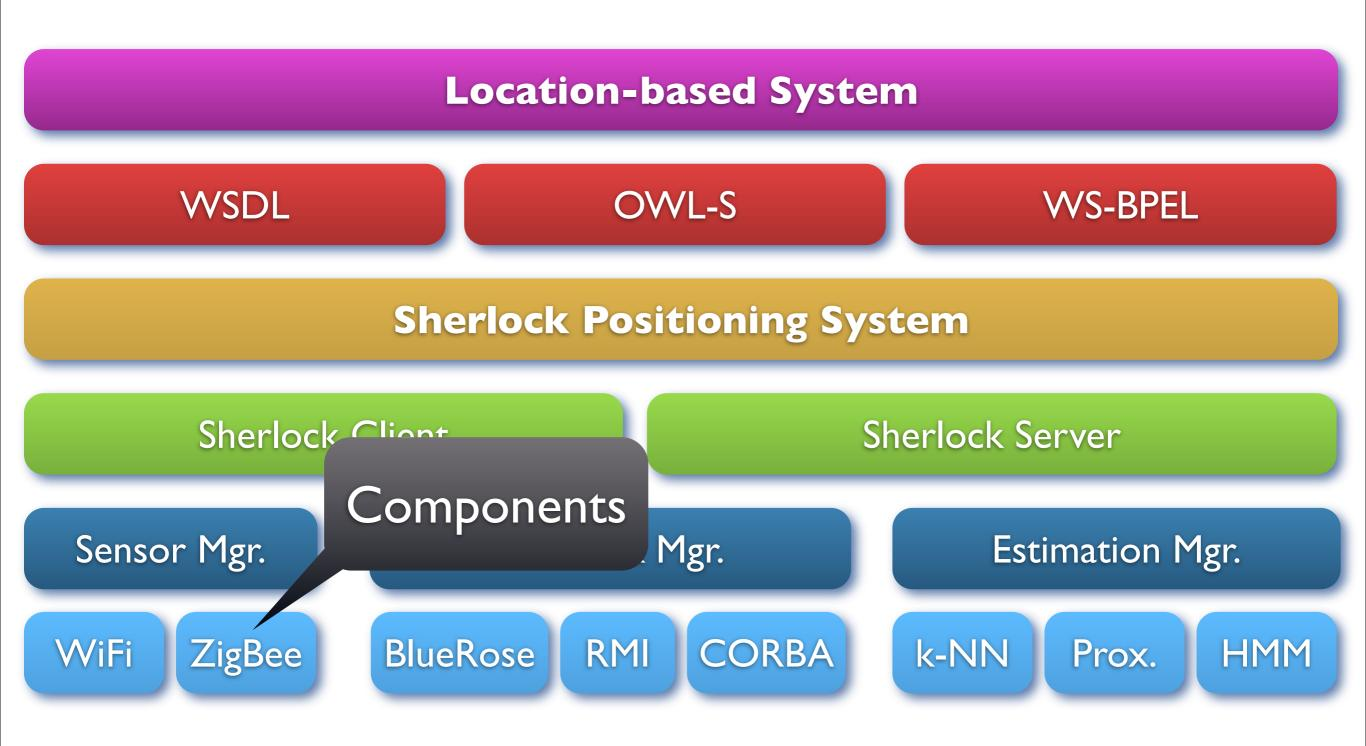





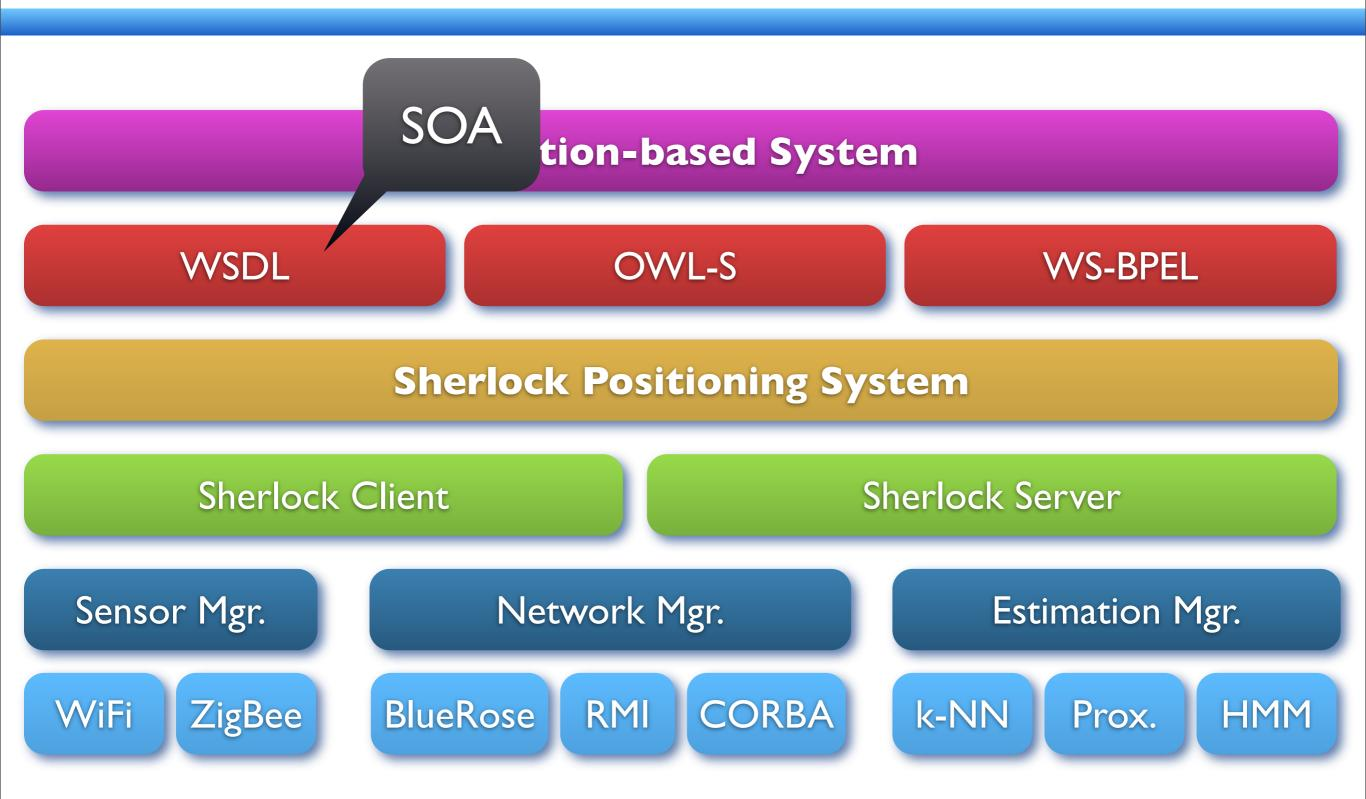





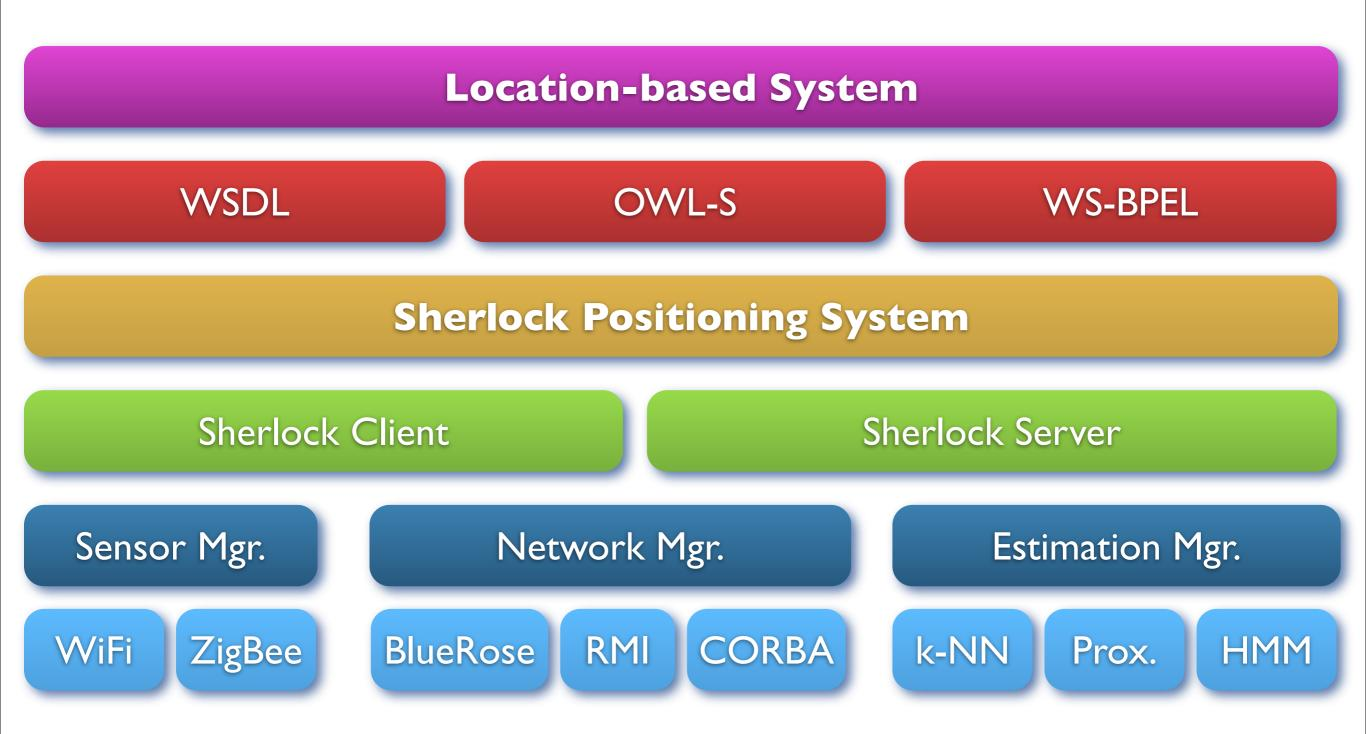


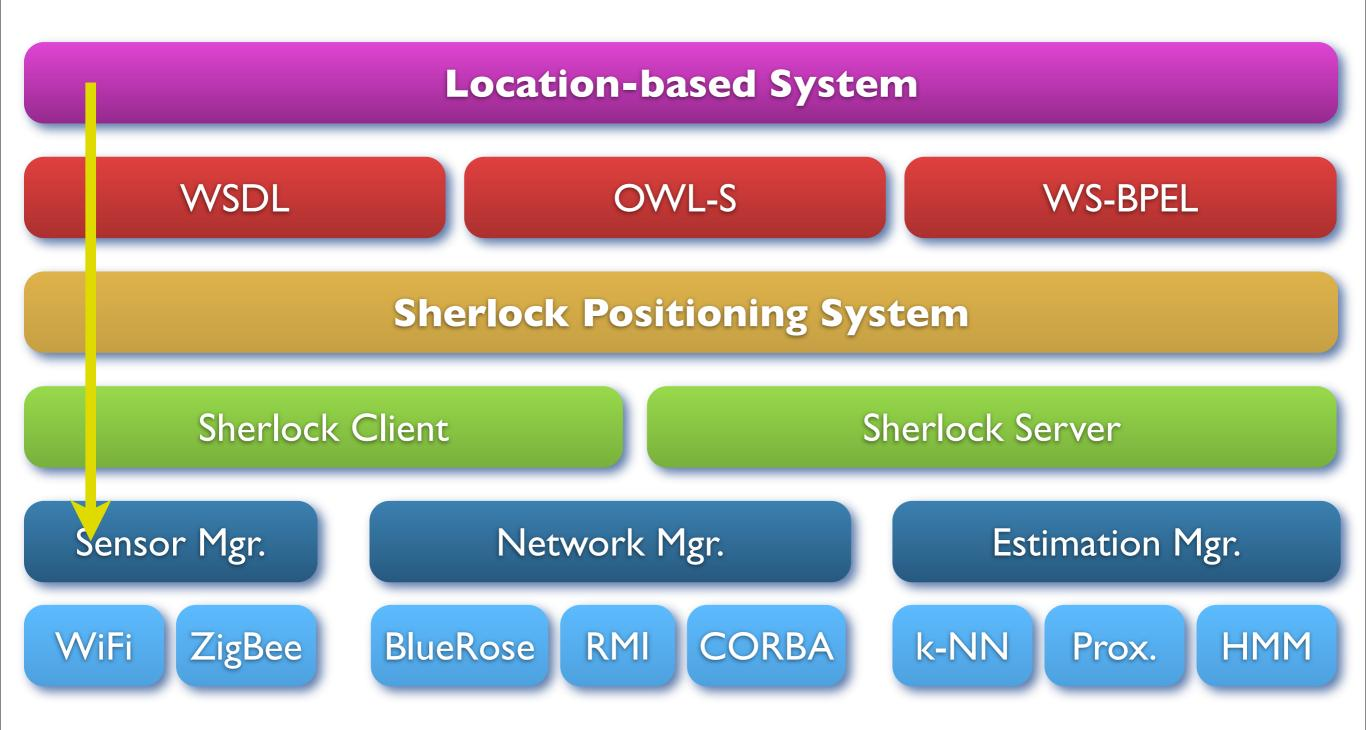





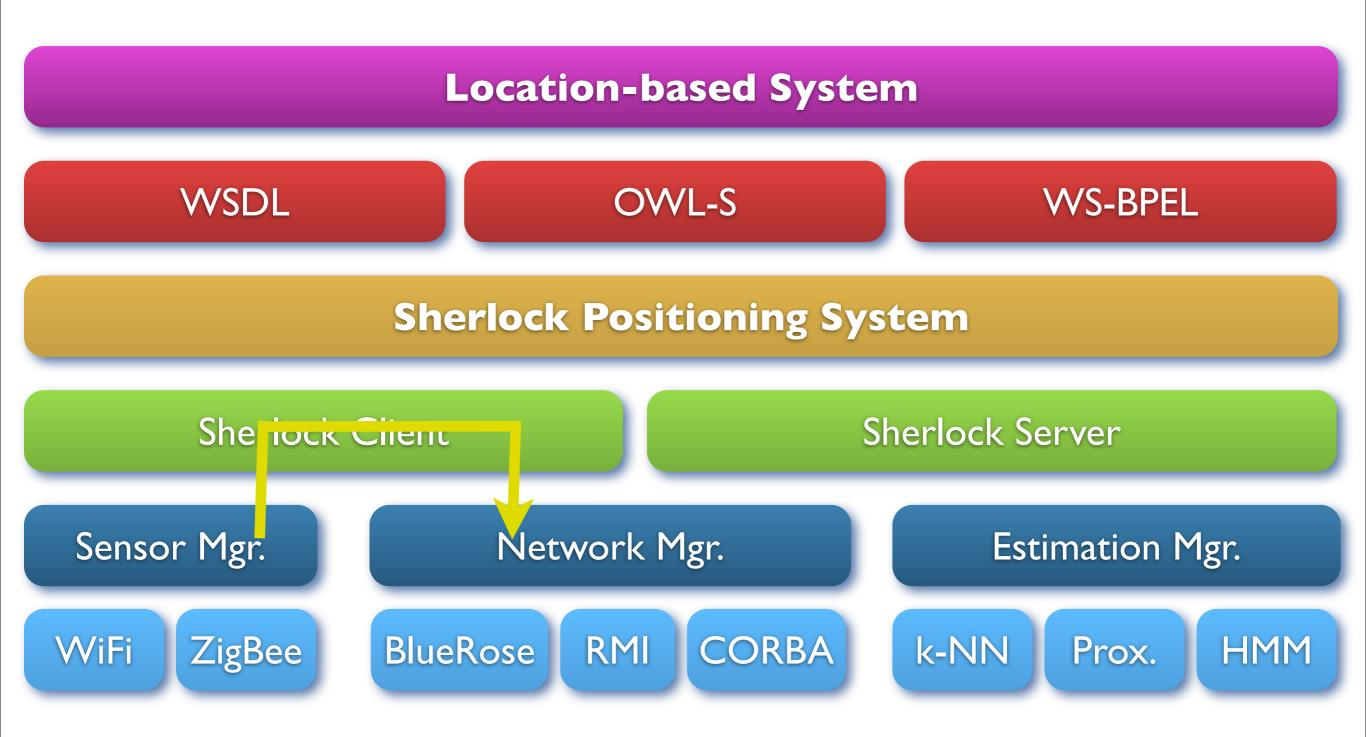





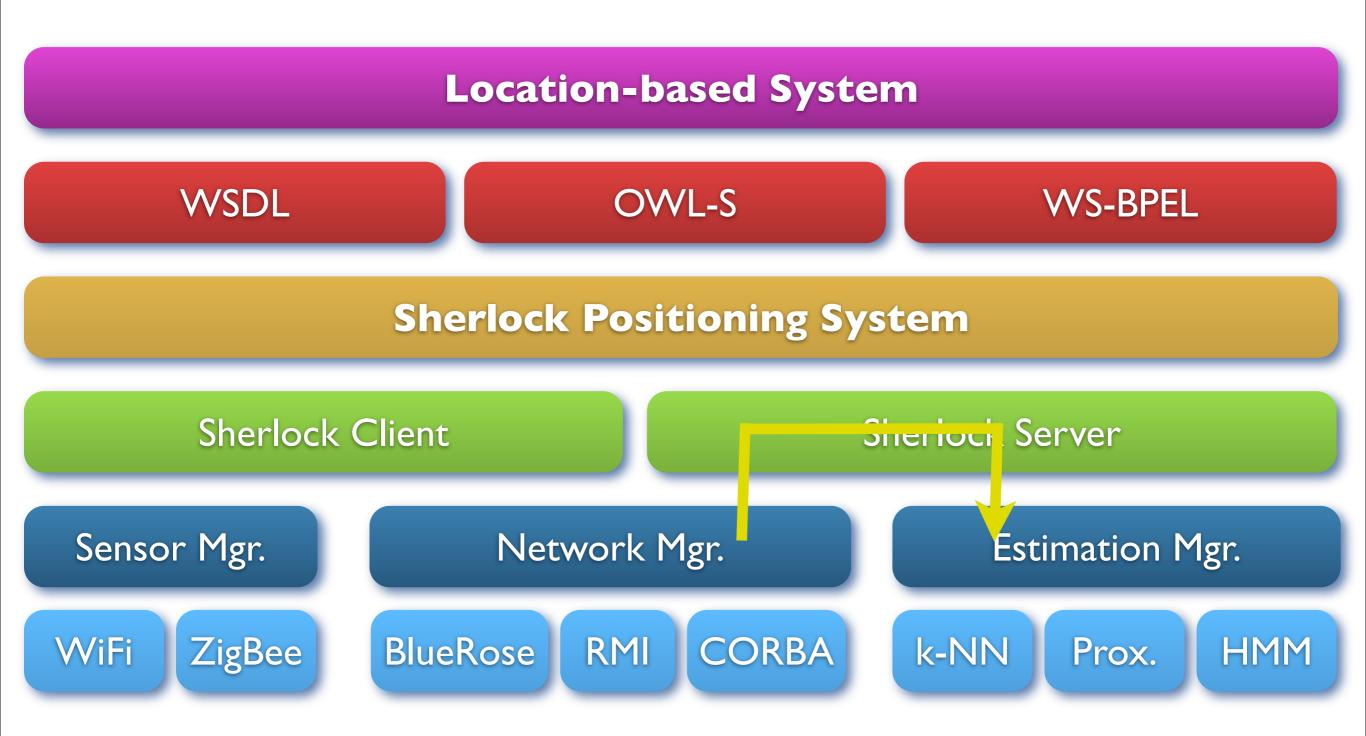





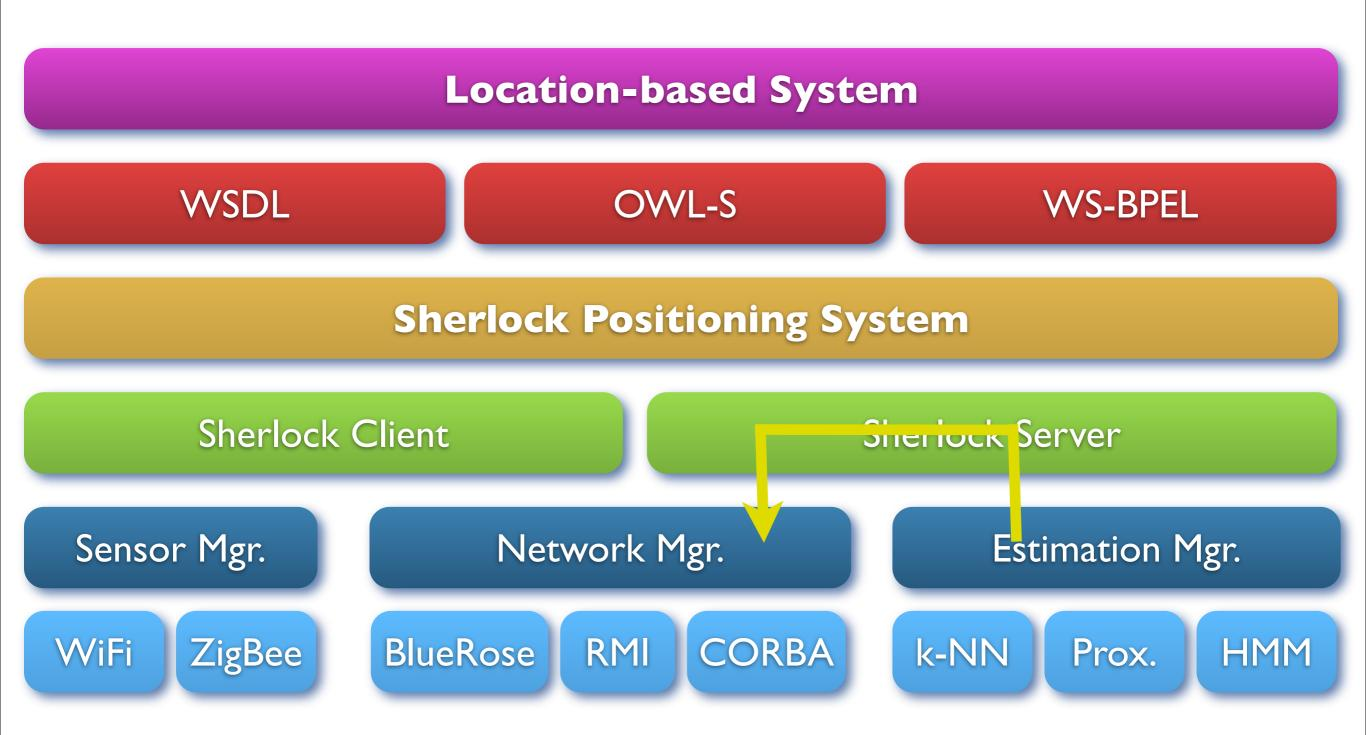





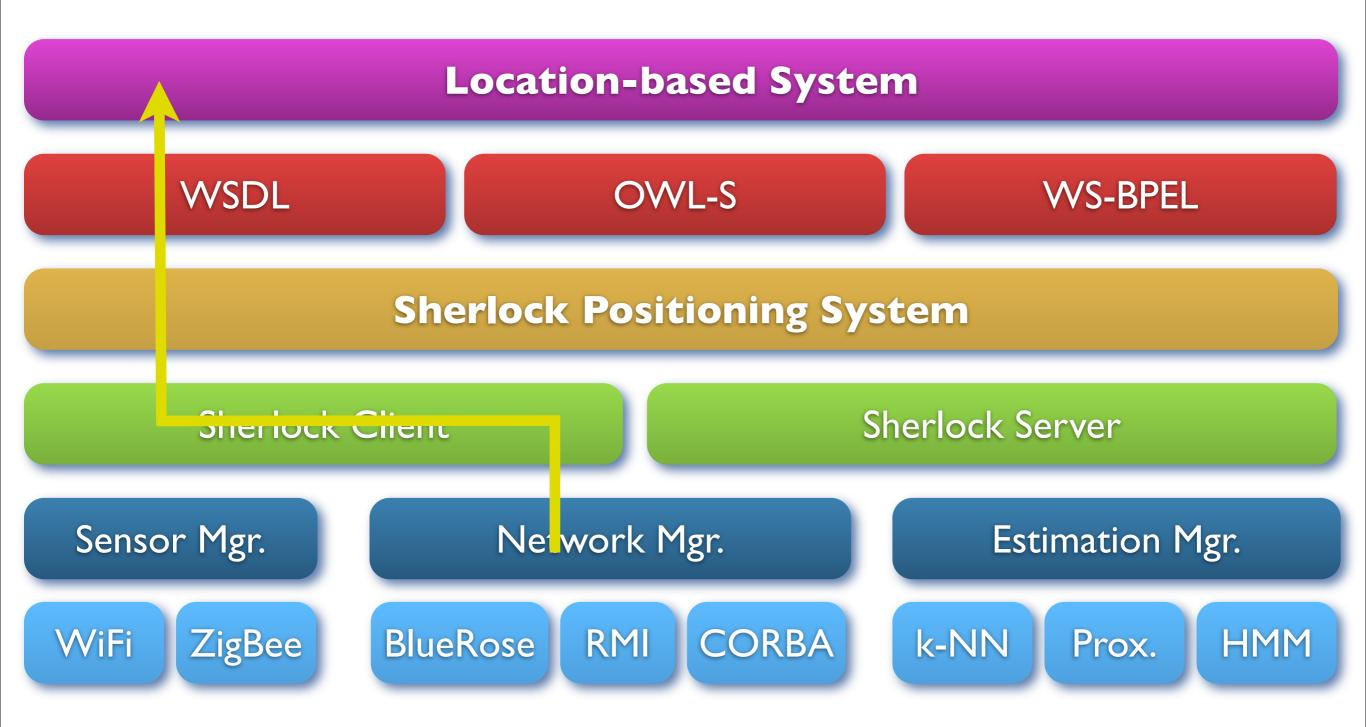




































k-Nearest Neighbors, measuring RSS

- Manhattan distance
- Euclidean distance
- k = 3, 5

$$L_{p} = \frac{1}{N} \left(\sum_{i=1}^{N} \frac{1}{w_{i}} \cdot |x_{i} - x_{i}'|^{p} \right)^{\frac{1}{p}}$$

Symbolic location indoors (Regions of interest)
 Absolute location outdoors

Conclusions

- Hybrid and adaptable Positioning System
 - Indoors / Outdoors
 - Technologies
 - Positioning algorithms
 - Positioning architectures
- Extensible
- Reusable support to LBS
- Satisfaction of Non-Functional Requirements

Thanks for your attention

Tomás Ruiz-López tomruiz@ugr.es





Sherlock: A Hybrid Positioning System based on Standard Technologies

EvAAL 2011

T. Ruiz-López, J.L. Garrido, C. Rodríguez Domínguez, M. Noguera

Department of Software Engineering University of Granada September 2011



i Home Lab

The iLoc indoor localisation system

Stefan Knauth⁽¹⁾, Lukas Kaufmann⁽²⁾, C. Jost⁽²⁾, Rolf Kistler⁽²⁾ and Alexander Klapproth⁽²⁾

¹ Stuttgart University of Applied Science – HFT Stuttgart

²Lucerne University of Applied Science

stefan.knauth@hft-stuttgart.de info@ihomelab.ch

The iHomeLab is the Swiss platform for ...

- Smart Home and AAL Research & Education
- newest Building Automation Products & Trends
- Events and Presentations
- National and International Partner Projects



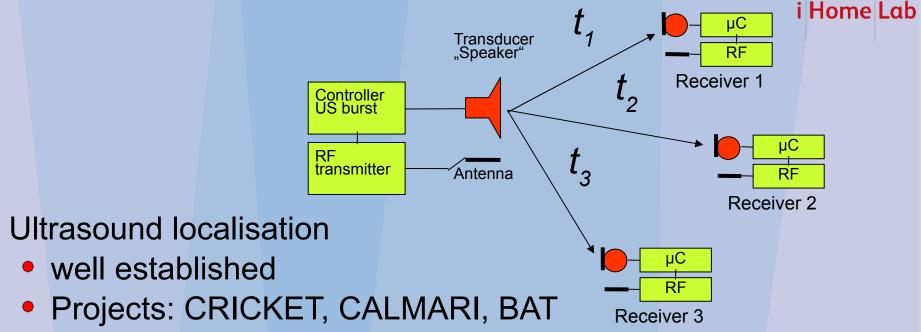
The Embedded Systems Lab at HFT Stuttgart

- is the German Research Partner for indoor localisation
- embedded and geo-software engineering
- National and International Partner Projects



iLoc ultrasound localisation

HOCHSCHULE



Accuracy below 10 cm

iLOC advantages

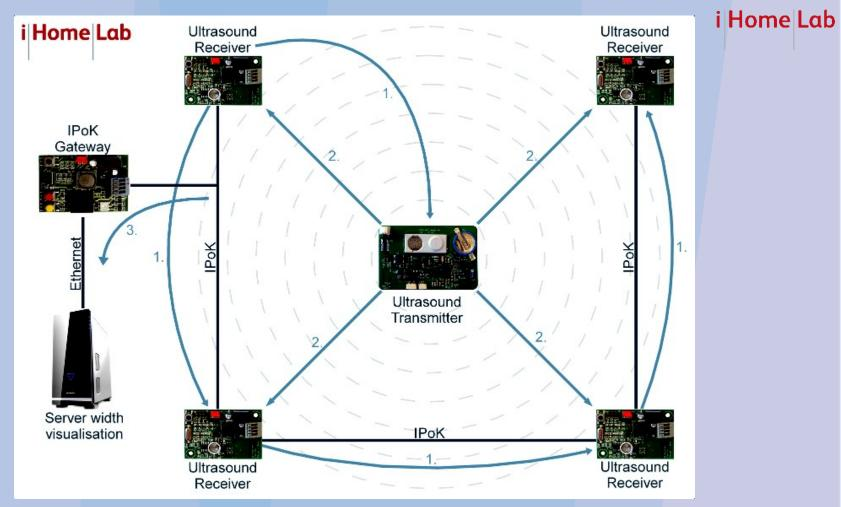
Hochschule für Technik

Stuttgart

- improved 2-point detection scheme (amplitude-TOA correction)
- 2 wire backbone bus system
- state-of-the-art hardware
- easy deployment (.. EvAAL approved !)

Principle of Operation

HOCHSCHULE LUZERN Engineering & Architecture



- Reference nodes (4 shown) are connected via IPoK backbone
- One (or alternating) Reference node sends out syncronisation pulses via RF and IPoK
- Mobile node (Badge) (center) transmitts a synchronized ultrasound pulse
- the US pulse reception time is recorded by the reference nodes and transmitted to a server

Mobile node hardware I









Localisation Tags

- Interactive (may send / receive data)
- Remotely updateable poweless e-book display
- Acceleration sensor, temperature sensor
- long battery life

deployment in the iHomeLab

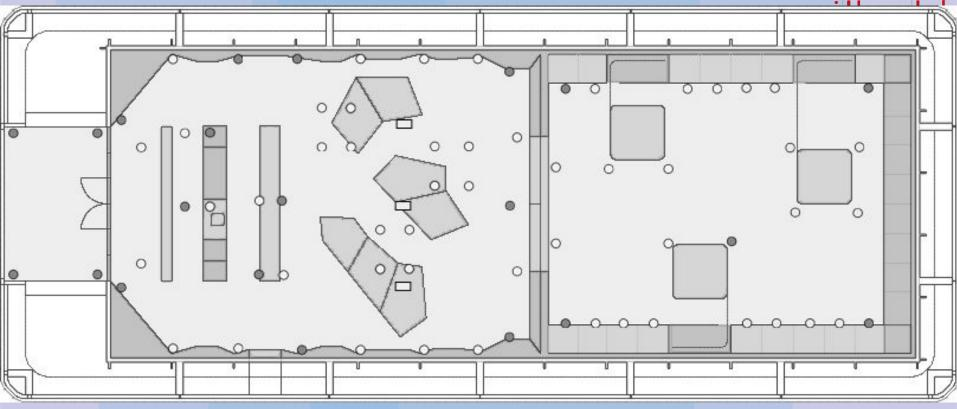




- Receivers are nearly invisible
- Obtained accuracy < 5 cm (mean deriv.)</p>
- 20 transmitters are detected with an update rate of 1 Hz

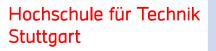
deployment in the iHomeLab II





volume 32 x 10 x 2 meters

- maximum signal range 16 m -> goal: not exceed 5 meters
- 50+ nodes in 6 bus lines
- reference node positions determined by "reverse engineering"



Visualisation

HOCHSCHULE LUZERN Engineering & Architecture

i Home Lab



Visualisation of bearers position in the iHomeLab

Visual Building Automation



i Home Lab

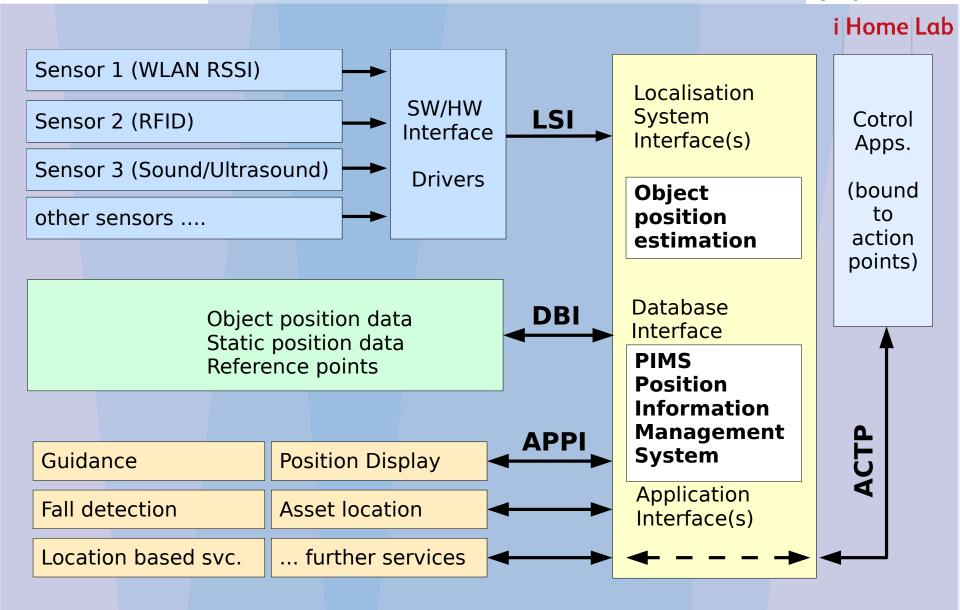


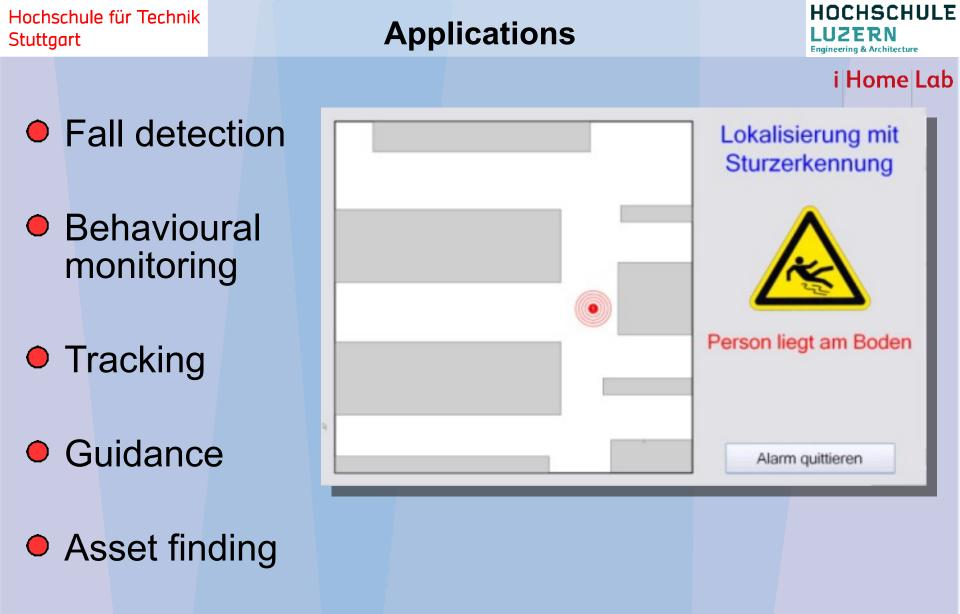
Position-based information & automation system control

Position Information Management

LUZERN Engineering & Architecture

HOCHSCHULE





Summary



i Home Lab

The iLoc indoor localisation system

- is currently deployed by iHomeLab / Lucerne University of Applied sciences and Stuttgart University of Applied Sciences
- allows accurate position determination of so-called tags, which can be for example attached to people
- 20 position estimates per second, to be distributed between number of applied tags. Accuracy below 10 cm
- needs moderate infrastructure
 - may be deployed temporarily
 - is currently not intended to be mass-deployed in households
- is open as research infrastructure for experiments in the frame of behavioural monitoring
- examples: behavioural monitoring, fall detection

Evaal / Outlook



Setup and Test run at Valencia

i Home Lab

- Positions of receivers were already defined in advance and adjusted by the roof grid
- 28 pre-wired receivers were taped on the lab roof
- Successful operation ... but learned a lot in the 3 hours
- Score ? (We will know it later ...)
- Opportunities
 - Competition brought together leading indoor localisation specialists and approaches from academia and industry
 - Expertise and technological leadership of the competitors is approved by EU AALOA/EvAAL not only by review but also by evaluation process of already existing prototypes and technologies
 - Great succes for EvAAL
 - \rightarrow joint project ?



i Home Lab

Thanks to the iLoc team members

Lukas Kaufmann, Mattias Schulz-Merkel, and Christian Jost

- for great efforts in providing the hardware, reconfiguring and extending the system software and providing the interfaces
- and of course for the negotiation at Valencia

Thanks to the EvAAL Team

- For their immense and probably not completely forseable effort in making this competition happen
- For great support and hospitality at Valencia
- For prompt clarifications of any issues
- For professionality and strict commitment to fairness and transparency

OwIPS: a Wi-Fi-based positioning system

Open WireLess Positioning System

Matteo CYPRIANI - matteo.cypriani@univ-fcomte.fr

University of Franche-Comté, France Computer Science Laboratory (LIFC)

Monday 26 September 2011





Matteo CYPRIANI – matteo.cypriani@univ-fcomte.fr

Outline

Overview

Architecture

Algorithms

Hardware



Matteo CYPRIANI – matteo.cypriani@univ-fcomte.fr

=(a²-b°

OwIPS

=(a²-b³)²

Outline



Overview of OwIPS

Wi-Fi signal strength-based positioning system.

 $=(a^{2}-b^{2})^{2}$

- Mainly indoor.
- Infrastructure-centred.
- Emphasis on:
 - fast & easy deployment;
 - low cost.



Matteo CYPRIANI – matteo.cypriani@univ-fcomte.fr

OwIPS

=(02-5)

Outline





Matteo CYPRIANI – matteo.cypriani@univ-fcomte.fr

OwlP:

Architecture

Mobile terminal Runs owlps-client

to send positioning requests.

Access point

Runs owlps-listener to:

00000

- capture requests,
- transmit them to the aggregator.

Aggregation server

Runs owlps-aggregator to:

- get requests from APs,
 aggregate identical
- aggregate identical requests sent by several APs,
- send aggregated requests to the positioning server.

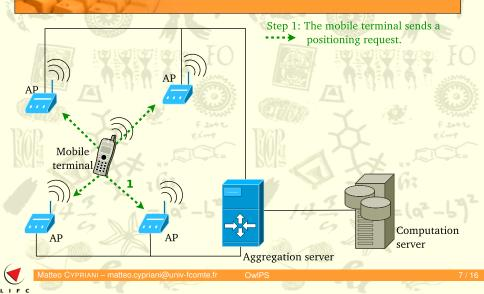
Positioning server

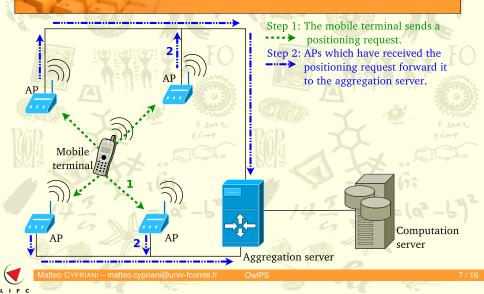
Runs owlps-positioning to:

- get aggregated requests from the aggregator,
- run positioning algorithms,
- provide results.



OwIPS

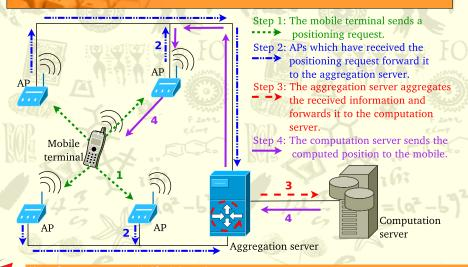




Step 1: The mobile terminal sends a positioning request. Step 2: APs which have received the positioning request forward it AP to the aggregation server. AP Step 3: The aggregation server aggregates the received information and forwards it to the computation server. Mobile terminal Computation AP AP server Aggregation server

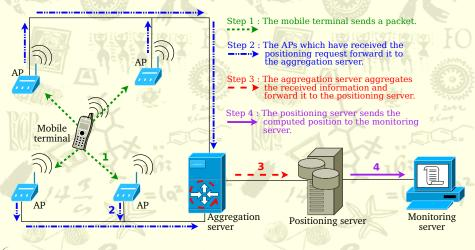


Matteo CYPRIANI – matteo.cypriani@univ-fcomte.fr





Matteo CYPRIANI – matteo.cypriani@univ-fcomte.fr





Matteo CYPRIANI – matteo.cypriani@univ-fcomte.fr (





Matteo CYPRIANI - matteo.cypriani@univ-fcomte.fr

OwIPS

Algorithms

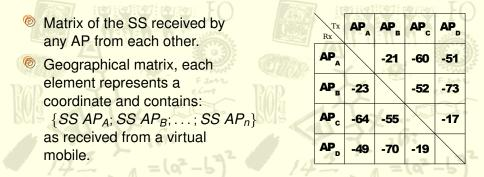
Several algorithms implemented:

- fingerprinting location,
- trilateration,
- hybrid fingerprinting-trilateration.
- Auto-calibration implemented for fingerprinting-based algorithms.
- Algorithm used for EvAAL: simple nearest neighbour with auto-calibration.



= (02-50

Auto-calibration





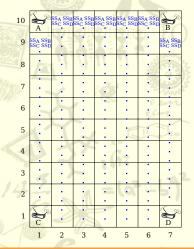
Matteo CYPRIANI – matteo.cypriani@univ-fcomte.fr

OwIPS

Auto-calibration

Matrix of the SS received by any AP from each other.

 Geographical matrix, each element represents a coordinate and contains: {SS AP_A; SS AP_B; ...; SS AP_n} as received from a virtual mobile.





Outline





Matteo CYPRIANI - matteo.cypriani@univ-fcomte.fr

OwIP

Hardware

4 Fonera 2.0g:

- Atheros AR2315 (180 MHz),
- 16 Mo RAM, 8 Mo flash,
- Wi-Fi Intel BG2200,
- 5 or 1.8 dBi antenna,
- OpenWrt.
- one more Fonera (mobile terminal).
- 1 PC (aggregation & positioning server).
- → Total cost < 1000 €.</p>



Matteo Cyprian

Matteo CYPRIANI – matteo.cypriani@univ-fcomte.fr

OwIPS

12/16

Old vs. new hardware





Matteo CYPRIANI – matteo.cypriani@univ-fcomte.fr

OwIPS

Conclusion

OwIPS: a Wi-Fi indoor positioning system:

- flexible, modular,
- self-calibrated, quick deployment,
- low-cost.

OwIPS: an experimental platform for research:

- several algorithms implemented, new ones can easily be added;
 - evaluation of localization techniques in identical conditions \rightarrow we can compare the results objectively.



Matteo CYPRIANI – matteo.cypriani@univ-fcomte.fr

Future work

Weaknesses:

- mediocre accuracy (nearest neighbour similarity function),
- poor fault tolerance,
- 2-D only with the self-calibration (goal: 2.5-D),
- on handling of mobile terminals' characteristics.
 Perspectives:
 - full-automated deployment,
 - outdoor positioning, combining positioning systems (Wi-Fi + GNSS, etc.)...



OwIPS: a Wi-Fi-based positioning system

Open WireLess Positioning System

Matteo CYPRIANI - matteo.cypriani@univ-fcomte.fr

University of Franche-Comté, France Computer Science Laboratory (LIFC)

Monday 26 September 2011





Matteo CYPRIANI – matteo.cypriani@univ-fcomte.fr

CapFloor - Indoor localization using capacitive proximity sensors

Andreas Braun, Henning Heggen

Fraunhofer Institute for Computer Graphics Research - IGD, Darmstadt, Germany



Topics

Capacitive proximity sensing

- Indoor localization
- Prototype
- Conclusion

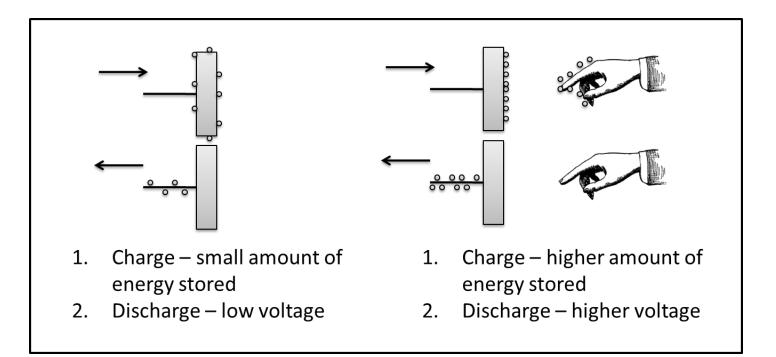


Capacitive proximity sensing





Capacitive proximity sensing





Topics

Capacitive proximity sensing

Indoor localization

- Prototype
- Conclusion



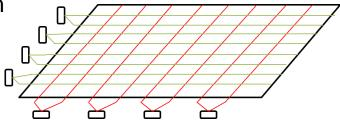
Indoor localization

Electrodes as wires in floor

Grid placement allows two-dimensional detection

Detect the presence of bodies on the floor

Measurement system placed on the edges only





Indoor localization

System capacitance depending on proximity and size of body

$$C = \varepsilon_0 \varepsilon_r \frac{A}{d}$$

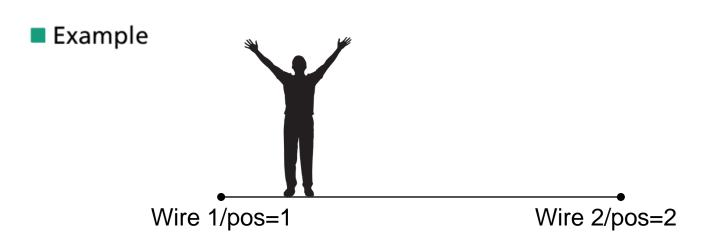
Distinguishing between lying/sitting/standing using thresholds

Detecting position using interpolation between sensors and their position in room – currently weighted average in two dimensions

$$\overline{e} = \frac{\sum_{i=1}^{n} w_i e_i}{\sum_{i=1}^{n} w_i}$$



Indoor localization



Reading Wire 1 – 1000, Reading Wire 2 – 300

$$pos = \frac{1 \cdot 1000 + 2 \cdot 300}{1000 + 300} \approx 1,23$$

Fraunhofer

EvAAL 2011 - Andreas Braun, Henning Heggen © 2011 Fraunhofer IGD

Topics

- Capacitive proximity sensing
- Indoor localization
- Prototype
- Conclusion



Prototype

- Electrode Mat
 - Two layers of insulated wires
 - Two/three wires on each sensor
- Open Source Sensors
 - CapToolKit
 - 8 channels
- Arduino Bluetooth transmission
 - Arduino Mega
 - Bluetooth Bee



Prototype

EvAAL setup

- Three mats with different electrode configuration
- Three mini-mats for AOI detection with different sensor
- Coverage around 25m² a third of area

Software

- XML based configuration of the different mats
- Interfacing different types of sensors
- Supporting different mat types
- universAAL-by-socket

Topics

- Capacitive proximity sensing
- Indoor localization
- Prototype
- Conclusion



Conclusion

- Ability to detect one person with a resolution of approximately 40cm
- Support of multiple sensor types
- Detection of falls possible
- System working through different types of floor covering
- Electrodes can be cut to fit rooms different response can be compensated





Future Work

- Get enough hardware!
- Large scale installation
- Detection of multiple persons, pets through historical data



Thank you for listening

Andreas Braun Fraunhofer IGD, Darmstadt, Germany andreas.braun@igd.fraunhofer.de



EvAAL 2011 - Andreas Braun, Henning Heggen © 2011 Fraunhofer IGD





Evaluating AAL Systems Through Competitive Benchmarking (EvAAL)

Technical (and less technical) aspects of the first competition

Stefano Chessa

Lecce, 26th September 2011

EvAAL : motivations

- Ambient Assisted Living (AAL) seeks for technical solutions for the improvement of the quality of life of elders and disabled.
- EvAAL aims at giving an impulse to research in AAL:
 - by identifying research challenges relevant to AAL
 - The **long term research challenge** of EvAAL is the evaluation of complex platforms for AAL
 - Short term research challenges are the evaluation of components/services of AAL systems
 - by making available to researchers the datasets obtained during the competition;
 - by contributing to the construction of a community of people interested in AAL.

The EvAAL 2011 team

- Steering board (9 members)
 Italy (3), Spain (3) Germany (2) Denmark (1)
- Program committee (17 members from Spain and Italy)
- Local and evaluation teams
 - You already know them



Competitors selection process

- Managed by the Technical Program Committee
 - Each submission was reviewed by two TPC members
- Selection of competitors among 10 submissions
 - 1 rejected because not suitable to AAL
 - 2 widthdrew
 - 1 admitted as guest
 - 6 admitted as competitors

Competitors

- 7 teams in Valencia
 - one was admitted as guest
- Teams and nationalities:
 - AIT Austria
 - CapFloor Germany (guest)
 - GEDES-UGR Spain
 - iLoc Germany / Switzerland
 - nCore Polaris Spain
 - OwIPS France
 - SNTUmicro Ukraine



Financing of EvAAL

- The ideal plan was to find sponsors
 - ... not easy : this was the first edition, EvAAL was not known
- The CIAMI Living Lab was offered for free (THANKS to TSB in Valencia)
- All the organization members were volunteers
- Some partners of the universAAL consortium offered to refund travel expenses to competitors
 - ISTI-CNR (IT)
 - Fraunhofer (GE)
 - Univ. Politecnica of Madrid (SP)
 - ITACA (SP)

Evaluation criteria

- Accuracy
 - This is the main purpose of a localization system
 - The score is attributed in a range of errors between 0 and 4 meters
 - An average error above 4 meters would mean that the system does not really know in which room the user is...
- Availability

— ...nobody wants a system that does not responds...

Evaluation criteria

- Installation complexity
 - Measure the invasiveness of the system installation in the home of the final user
 - Think whether if you would be happy to install these systems in your home...
- Integrability in AAL systems
 - How easy is to use your system from the point of view of AAL applications programmers

Evaluation criteria

- User acceptance
 - Would you use your system in your daily life?
 - More advanced and better engineered systems where advantaged against research prototypes...
 - ... but we considered also your system in the perspective of an engineering
 - Each evaluation committee member gave his own opinion and score
 - There's room for improvements here...

What's next?

EvAAL 2011 had been a great experience for us

- We are now planning EvAAL 2012

 You already received the call for ideas
- We need involvement of people in terms of:
 - Ideas (new tracks?)
 - Participation to committees
 - Hosting and organization
 - In perspective, people willing to continue EvAAL in the years to come